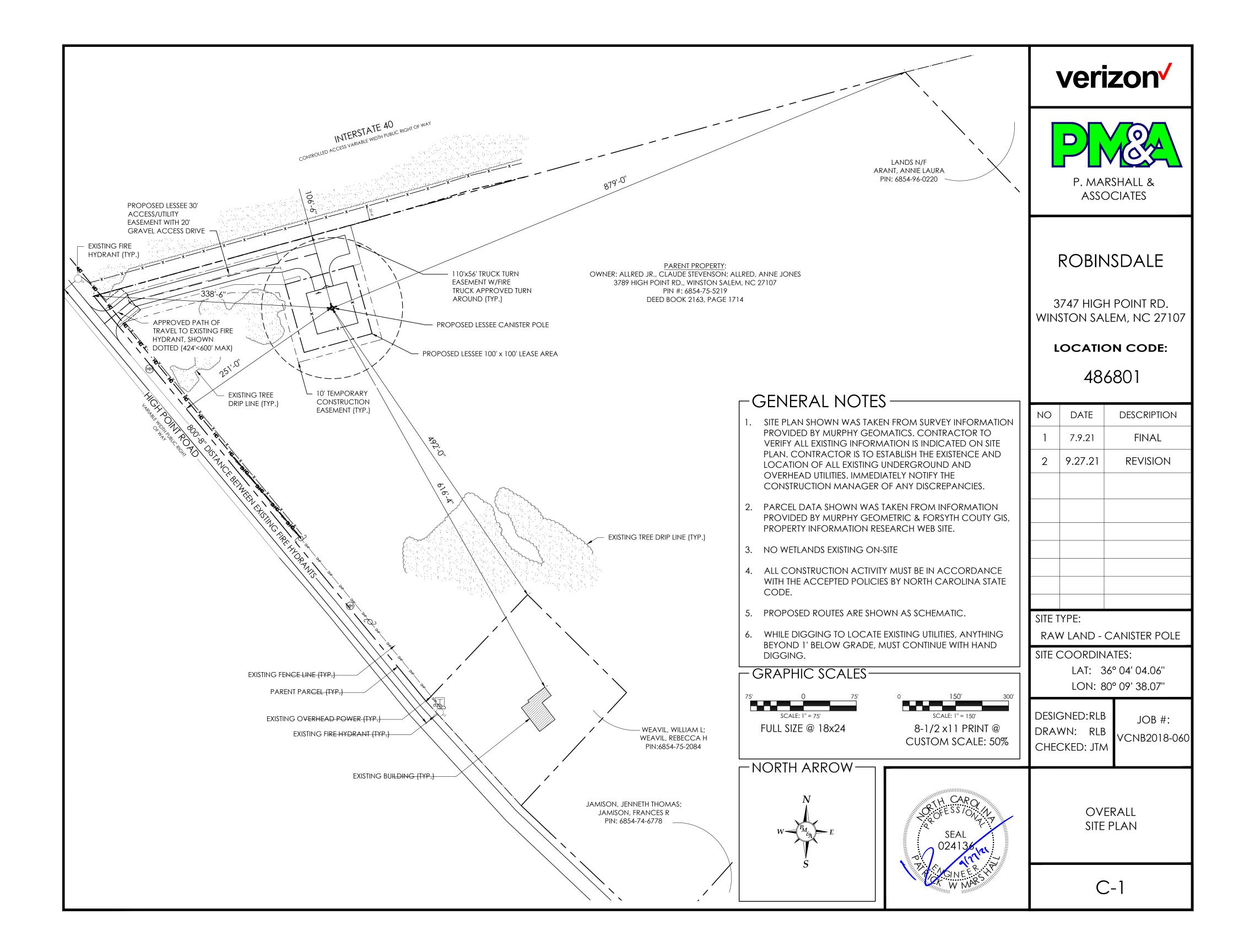
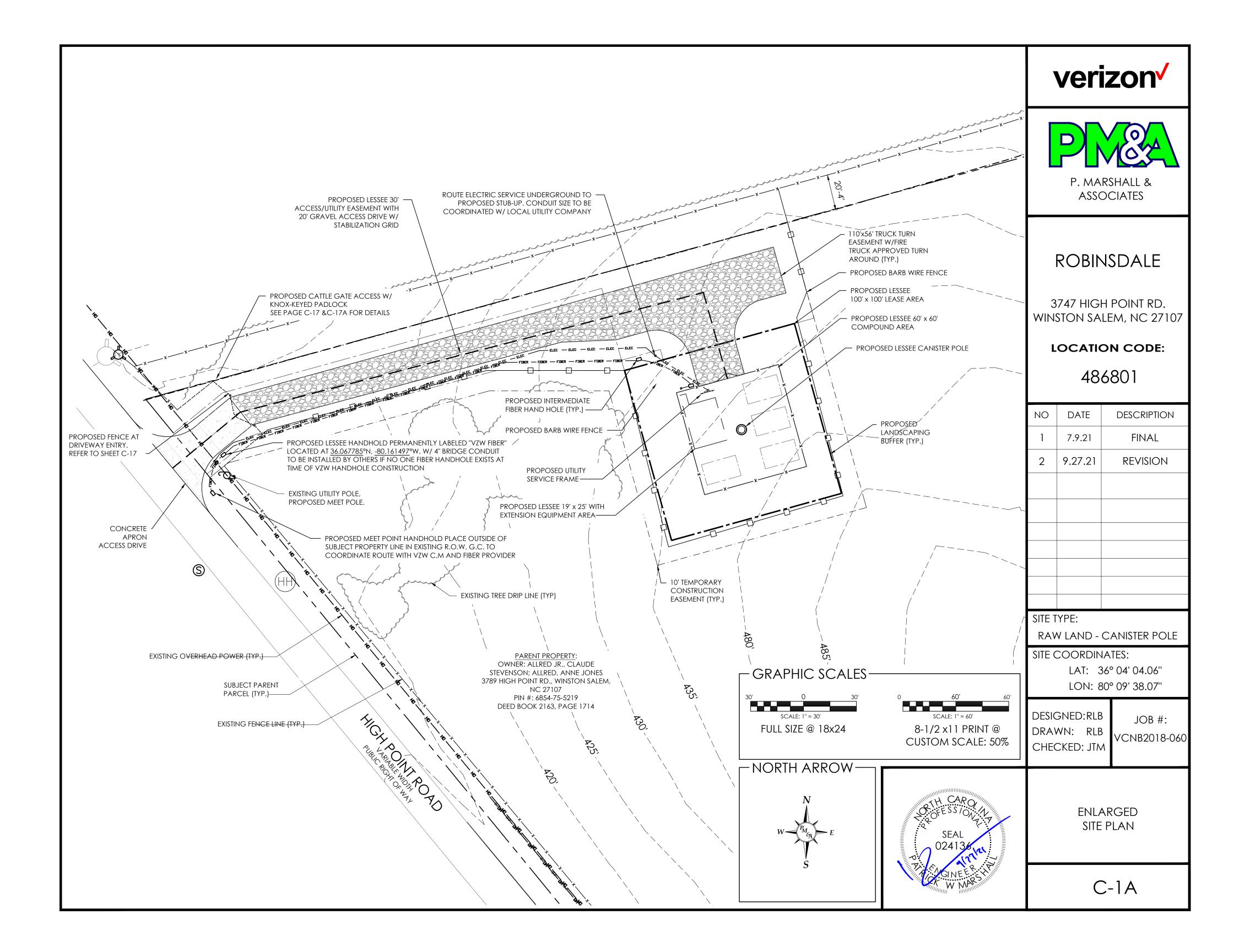
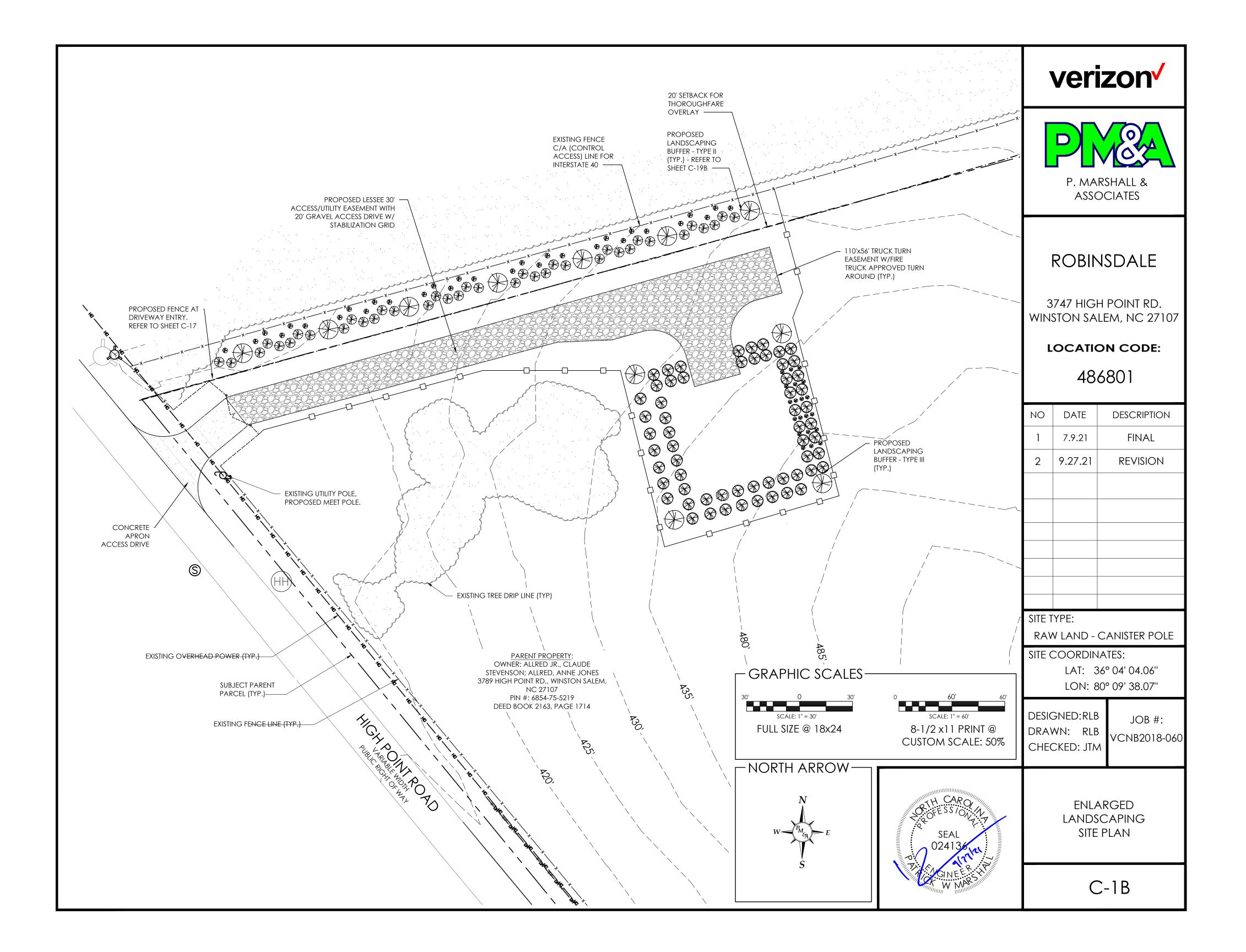
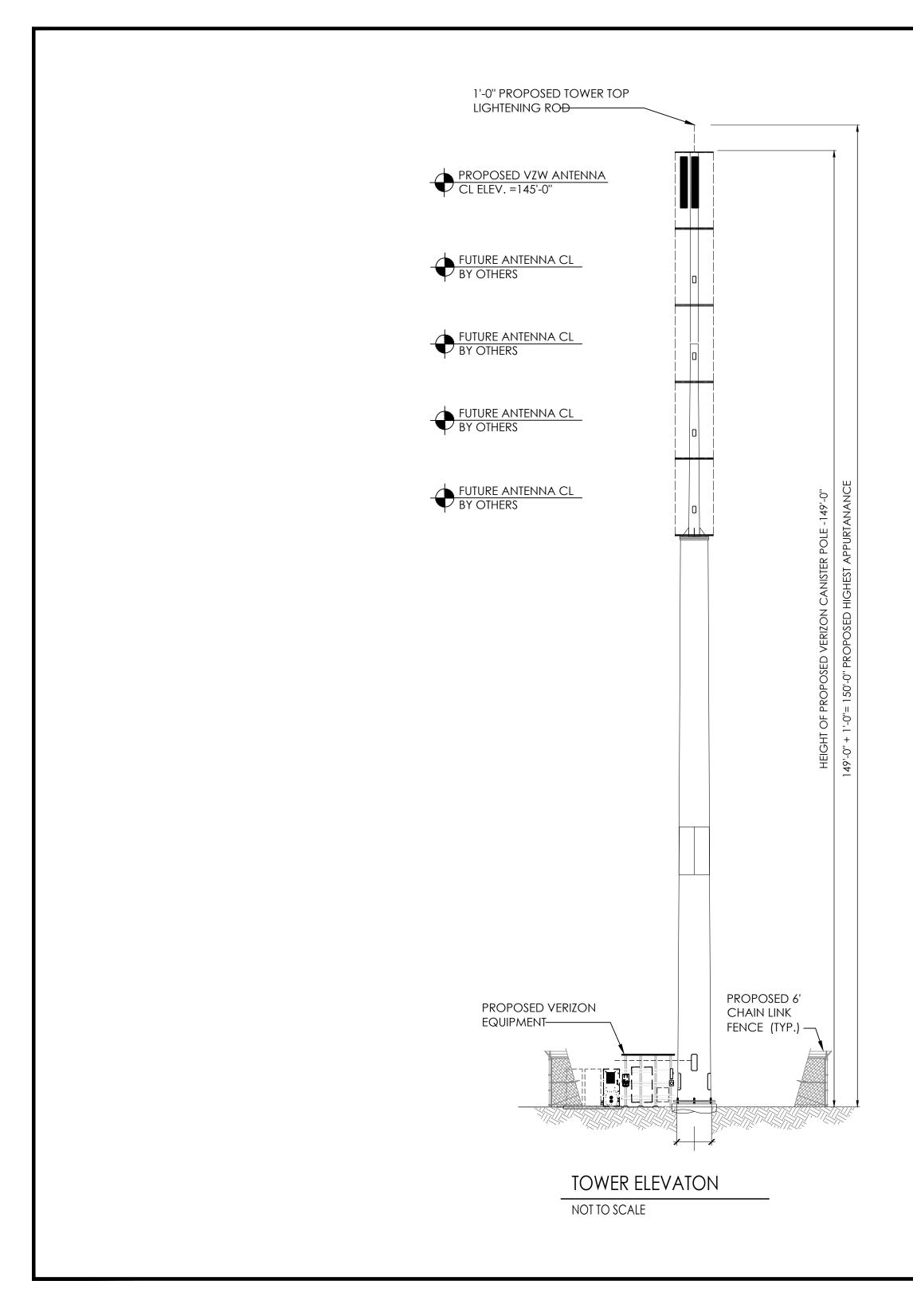


			veri	zon	
SITE TYPE:	RAW LAND - CANISTER POLE				
SITE ADDRESS:	3747 HIGH POINT RD. WINSTON SALEM, NC 27107				
SITE LATITUDE: SITE LONGITUDE: GND ELEVATION (AMSL): TOWER HGHT (AGL.):	36° 04' 04.06" -80° 09' 38.07" 836.3' ±3' 150'		P. MARSHALL &		
RAD. CENTER (AGL.):	145'		ASSO	CIATES	
JURISDICTION: PIN #: ZONING DISTRICT:	WINSTON-SALEM 68547552190000 R-9				
PROPOSED IMPERVIOUS SURFACE:	10,526 SQ.FT.		ROBIN	SDALE	
POWER COMPANY:	DUKE ENERGY		3747 HIGH POINT RD. WINSTON SALEM, NC 27107		
FIBER PROVIDER:	AT&T		LOCATION CODE:		
-SHEET INDEX					
T-1 TITLE SHEET & PROJECT - SURVEY	INFORMATION		486	108	
T-1A:T-1B APPENDIX SHEETS T-2A:T-2B GENERAL NOTES		NO	DATE	DESCRIPTION	
C-1 OVERALL SITE PLAN C-1A ENLARGED SITE PLAN C-1B ENLARGED LANDSCAP		1	7.9.21	FINAL	
C-1B ENLARGED LANDSCAP C-2 COMPOUND DETAIL C-3 TOWER ELEVATION			9.27.21	REVISION	
<ul> <li>C-5 SIGNAGE DETAILS</li> <li>C-6 UTILITY H-FRAME TRENCHING &amp; CONDUIT DETAIL</li> <li>C-7 DETAILED EQUIPMENT PLAN A</li> <li>C-8 ROUTING &amp; DETAILED EQUIPMENT PLAN B</li> <li>C-9 FOUNDATION NOTES AND DETAILS</li> <li>C-10 EQUIPMENT DETAILS</li> <li>C-10A EQUIPMENT DETAILS</li> <li>C-11 ICE BRIDGE AND GPS DETAILS</li> <li>C-12 VERIZON H-FRAME DETAIL I</li> <li>C-13 VERIZON H-FRAME DETAIL II</li> <li>C-14 TOWER ELEVATION &amp; ANTENNA ORIENTATION</li> <li>C-15 GRADING, EROSION CONTROL &amp; LANDSCAPING GENERAL NOTES</li> <li>C-16 GRADING AND EROSION CONTROL PLAN</li> <li>C-17 ACCESS GATE &amp; BARBED WIRE FENCE</li> <li>C-18 EROSION CONTROL DETAILS</li> <li>C-19A LANDSCAPING PLAN</li> <li>C-19B LANDSCAPING PLAN (THOROUGHFARE)</li> <li>C-20 LIQUID PROPANE DETAILS</li> </ul>			COORDINA	CANISTER POLE ATES: 0° 04' 04.06''	
ELECTRICAL NOTES ELECTRICAL RISER AND ONE-LINE DIAGRAM GROUNDING NOTES			LON: 80	° 09' 38.07''	
<ul> <li>E-4 GROUNDING PLAN</li> <li>E-5 GROUNDING SYSTEM SINGLE LINE DIAGRAM</li> <li>E-6 COAX/TOWER GROUNDING SCHEMATIC</li> <li>E-7 GROUNDING DETAILS</li> <li>E-8 GROUNDING DETAILS</li> </ul>		DRA	DESIGNED:RLB JOB #: DRAWN: RLB CHECKED: JTM		
CALL					
BEFORE YOU DIG					
NC ONE-CA	LL SEAL		TITLE SHEET		
$\sim$ 1 1					









verizon				
P. MARSHALL & ASSOCIATES				
ROBINSDALE 3747 HIGH POINT RD. WINSTON SALEM, NC 27107 LOCATION CODE: 486801				
NO	DATE	DESCRIPTION		
1	7.9.21	FINAL		
2	9.27.21	REVISION		
SITE TYPE:				
RAW LAND - CANISTER POLE SITE COORDINATES:				
LAT: 36° 04' 04.06'' LON: 80° 09' 38.07''				
DRAV	GNED:RLB VN: RLB CKED: JTN	VCNB2018-060		
TOWER ELEVATION				

